

14/01/2013 jlmewing

Wyong Shire Council ABN 47 054 613 735 DX 7306, PO Box 20, Wyong, NSW, Australia 2259 Ph: (02) 43 50 5555 Fax: (02) 4351 2098



MAP EXTRACT

Scale 1:25000

Note: Data is not survey accurate. Scale is representation only.

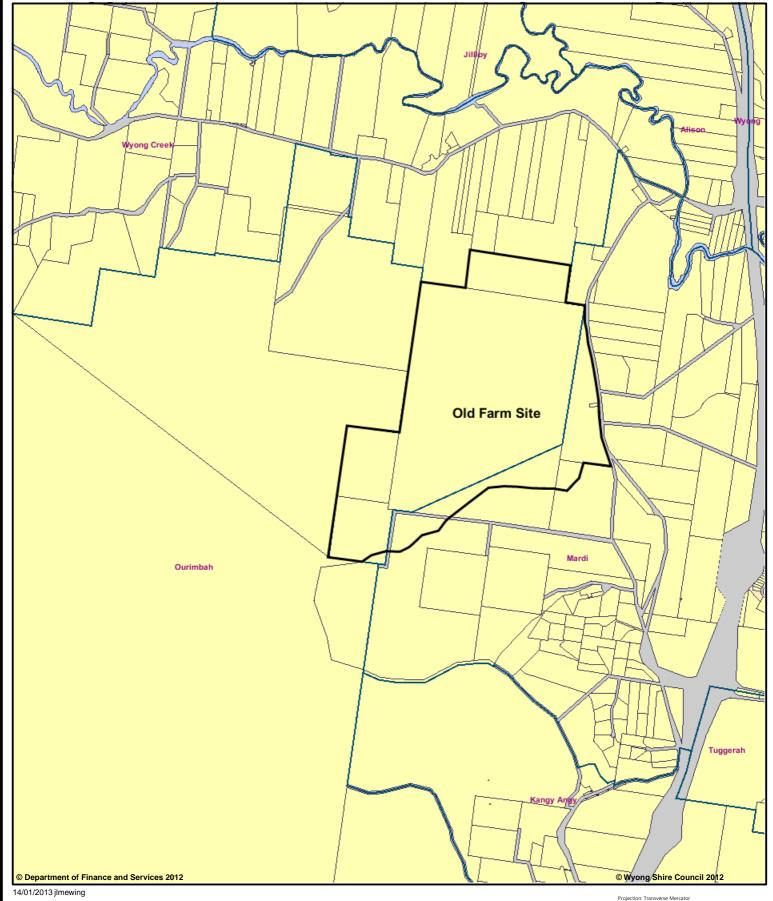
Projection: Transverse Mercator Projected Co-Ordinate System: GDA_1994_MGA_Zone56 Geographic Co-Ordinate System: GCS_GDA_1994

© Wyong Shire Council 2012 © Department of Finance and Services 2012

Disclaimer



Base Cadastre is part of the Digital Cadastral Database supplied by the NSW Land and Property Management Information. (IPI). a division of the Department of Finance and Services. Any person whose legal rights may be affected, or intends to act on any cadastral Information shown on this plan should verify such information by consulting the LPMA before so acting.



Wyong Shire Council ABN 47 054 613 735 DX 7306, PO Box 20, Wyong, NSW, Australia 2259 Ph: (02) 43 50 5555 Fax: (02) 4351 2098

Web: www.wyong.nsw.gov.au Email: wsc@wyong.nsw.gov.au



MAP EXTRACT

Scale 1:25000

Note: Data is not survey accurate. Scale is representation only.

Projection: Transverse Mercator Projected Co-Ordinate System: GDA_1994_MGA_Zone56 Geographic Co-Ordinate System: GCS_GDA_1994

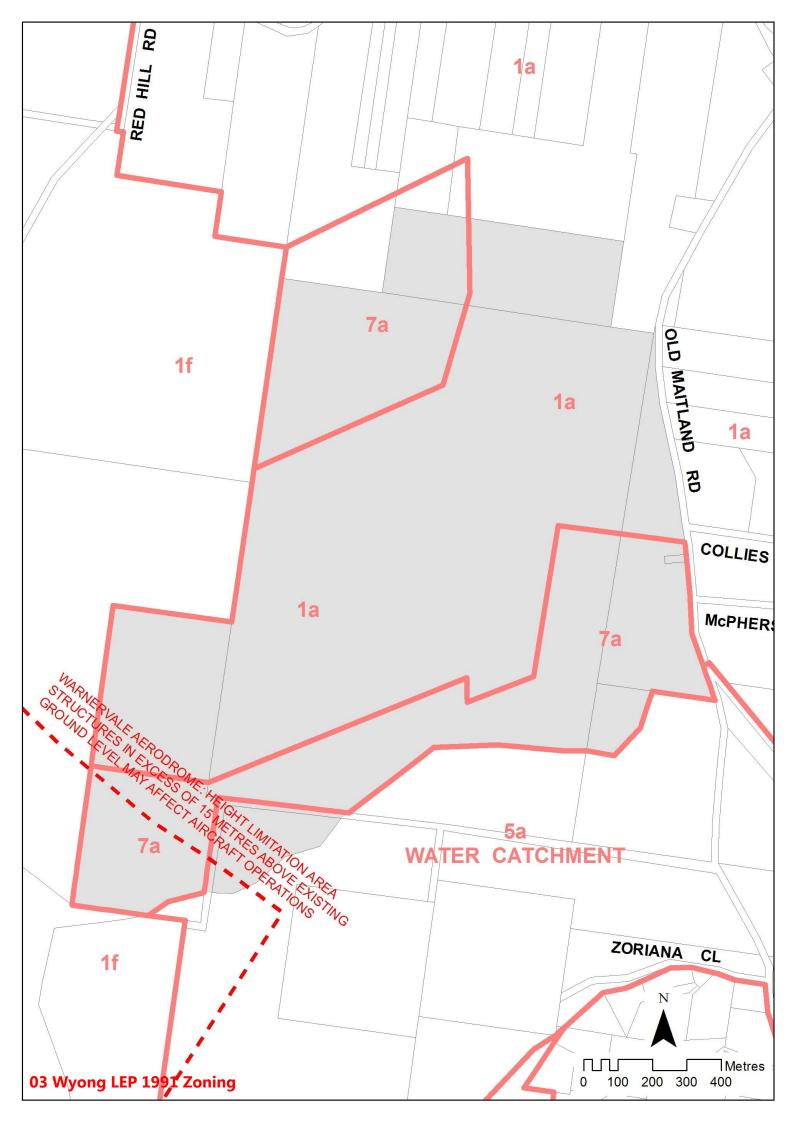
© Wyong Shire Council 2012 © Department of Finance and Services 2012

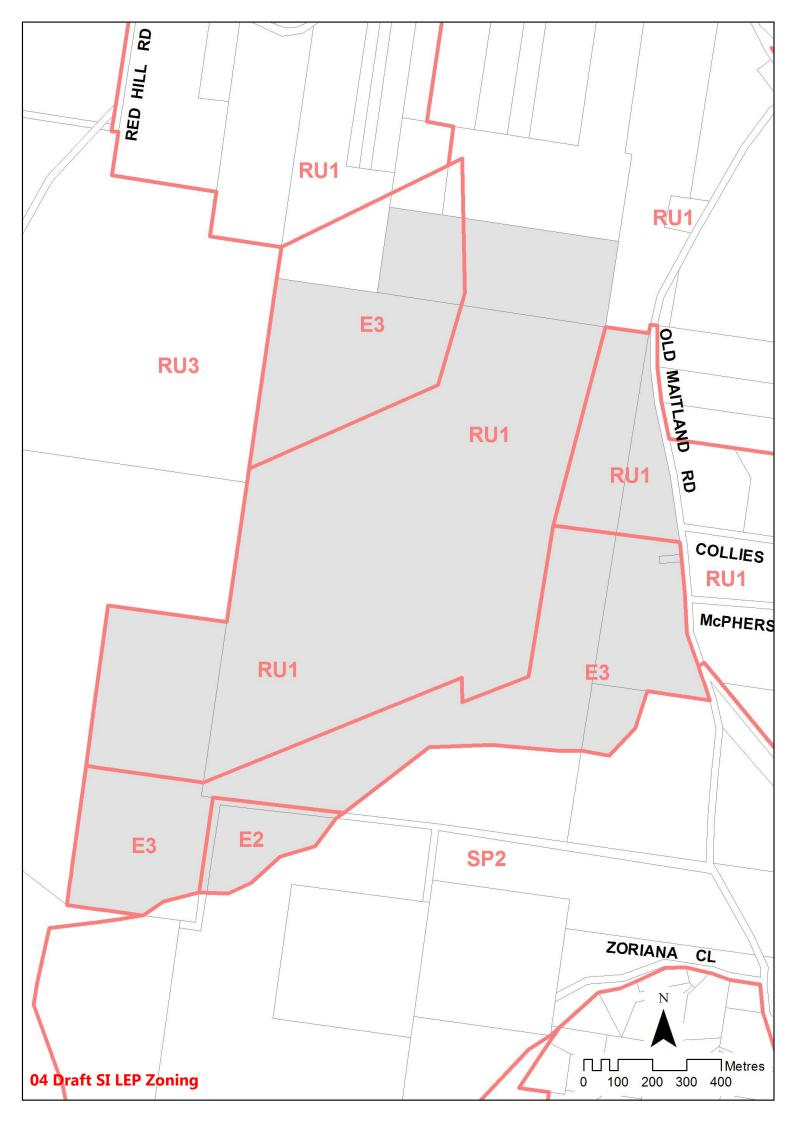
Disclaimer



Base Cadastre is part of the Digital Cadastral Database supplied by the NSW Land and Property Management Information, (LPI), a division of the Department of Finance and Services. Any person whose legal rights may be affected, or intends to act on any cadastral information shown on this plan should verify such information by consulting the LPMA before so acting.

Michael Whittaker





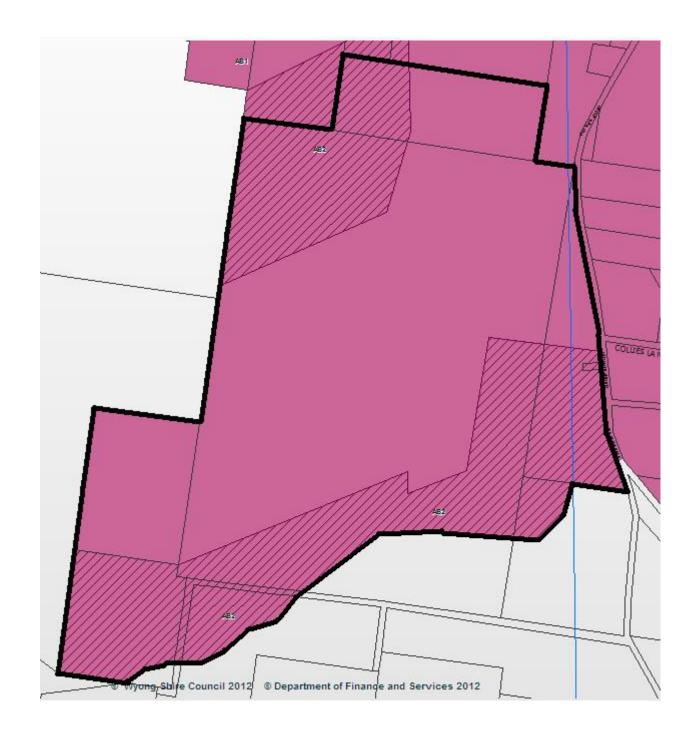
Minimum Lot Size (sq m)

G 450 sqm

V 2 ha

AB1 20 ha

A62 40 ha





NOTE: Zone boundaries in accordance with previously adopted Wyong draft Local Environmental Plan.

Adopted by Council 25 June 2003.

